26 tours with a full range of difficulty, for beginners and pros

02 Giglachsee Tour (w)

The highlight for athletic mountain bikers in the Schladming Tau-

ern. This challenging tour from Ursprungalm to Giglachseen leads with steep ascents over forest and gravel paths. However, every meter of altitude is rewarded with stunning mountain and water

Please note: In order to keep the bus schedule, we ask you to allow other road users to overtake quickly and thus avoid queues. **Biking permitted:** May 15th to October 31st; 1 h after sunrise until 1 h before sunset

03 Rohrmoos Tour

Starting point: Bus stop Planet Planai \rightarrow 41,8 km $\uparrow \downarrow$ 828 m Condition

don't have a lot of experience on mountain bikes.

minor detours possible due to logging.

Biking permitted: 1 h after sunrise until 1 h before sunset

Important: until May 31st and from September 30th,

The Rohrmoos Tour takes you on a ride through the countryside of Schladming, Rohrmoos and Pichl with relatively few climbs. Many

Starting point: Sport Hauser Kaibling refreshment opportunities along the way. Ideal for beginners who \rightarrow 39,7 km $\uparrow \downarrow$ 1320 m Condition The long climb is rewarded with magnificent views. From the start, you will set out in the direction of Birnberg, continuing over the Strimitzen. At the Burgstallerhof, an 8 km-long mountain stage

08 Stornalm Tour

views of Ennstal.

601 Vorberg Trail

Schladminger Tauern.

Rittis- and Kulmberg.

7 Ramsau Tour

Starting point: event center Ramsau

Tip: Combined with the Vorberg Trail (No. 601).

Starting point: Pension Vorberghof

 \rightarrow 5,0 km $\stackrel{\wedge}{=}$ 92 m $\stackrel{\searrow}{=}$ 144 m

This trail with exposed roots and plenty of flow is also a popular

of the Ramsau plateau and treats you to beautiful views of the

From the Ramsau high plateau via a moderately steep forestry

lane up to the Türlwandhütte. After riding down via the Dachstein-

strasse, you come to stages along gravelly forestry lanes up to the

choice for local bikers. This natural shared trail runs along the edge

Biking permitted: 2 h after sunrise until 2 h before sunset **Tip:** Park your bike at the end of the forestry road, then continue on foot to the summit of the Kufstein.

begins. The extended climb is constantly rewarded with marvelous



Important notice:

Extensive construction work at

restrictions on MTB tours. Please

online at: schladming-dachstein.at/

Hauser Kaibling may lead to

observe diversions and check

Biking permitted: April – August, 7:30 AM – 6 PM;

asphalted mountain road with car traffic.

September – October, 7:30 AM – 4 PM

91 Gumpental Tour

Via the Oberhausberg, you access this scenic panoramic route,

which mostly runs on forest and gravel roads. Only the return

journey from the Bodensee to Sport Hauser Kaibling follows an

hauser-kaibling.

09 Kaibling Tour

04 Planai Tour 🍅

Starting point: Bus stop Planet Planai

Through the Talbachklamm, the route leisurely descends into the Untertal and continues over partially asphalted mountain roads to the Planai middle station. Here, the highlight of the tour begins

with the Uphill Flow Trail. This easily rideable path leads with

moderate incline through mountain forests and a high moor. The

descent either follows the blue trails through the bike park or con-

tinuously along the Planaistraße to Schladming. **Biking permitted:** from 9 AM to 6 PM, 9 € Bikepark-entry fee **Tip:** Shorten the tour and take the Planai gondola to the middle station

|05| Panorama Tour |

Starting point: Bus stop Planet Planai \rightarrow 58,7 km $\uparrow \downarrow$ 1481 m Condition

This tour is an absolute must! From Schladming, the tour takes you via Birnberg to Ramsau and on to the Türlwandhütte. Passing the rustic huts at the Neustattalm, the south face of the Dachstein appears almost close enough to touch. And with a little bit of luck, you might even catch sight of a marmot family close to the Bachlalm.

⁰⁶ Sonnseitn Tour

Starting point: Bus stop Planet Planai \rightarrow 27,1 km $\uparrow \downarrow$ 420 m Condition

trails? If so, combine this tour with the Vorberg- & Horner Trail!

Variety-filled tour on the sunny side of upper Ennstal. After some short paved passages, the tour alternates between forestry lanes and narrow, but easily bikeable paths. In the mood for more single-

Starting point: Sport Hauser Kaibling → 20,4 km ↑ 743 m √ 743 m Condition Ride up on the 8-passenger gondola – from there, a climb of 100 vertical meters, forestry lanes and country pathways bring you to Gumpental. Passing mountain huts that invite you to stop in for a refreshment break, you will now take the paved road back to your



Starting point: Sport Hauser Kaibling

→ 55,4 km ↑ 1586 m Condition

5 climbs – 5 downhills, a beautiful all-day tour for bikers who are in good condition. To begin with, the tour takes you to the top of the scenic Assacher Scharte. And from there down a winding paved road to Gröbming. An alpine pathway from the Bodensee to Gumpental is the crowning glory of this tour.

Biking permitted: April – August, 7:30 AM – 6 PM; September – October, 7:30 AM – 4 PM

11 Aich Tour

Starting point: Aich village square → 32,3 km 🗘 984 m

Along the Enns Bike Path in the direction of Weissenbach, just outside Ruperting, you begin the climb up to Gumpenberg. Following a variety-packed alpine pathway, the tour brings you to Seewigtal and then to the top of the Pruggererberg. After returning to the

Biking permitted: April – August, 7:30 AM – 6 PM;

valley, the Enns Bike Path will bring you back to your original

12 Strubschlucht Tour

September – October, 7:30 AM – 4 PM

Starting point: Pruggern Municipal Office

 \rightarrow 34,7 km $\uparrow \downarrow$ 1271 m Condition The highlight of this tour comes when you make your way through the Strubschlucht gorge between Kleinsölk and Großsölk. The trail out of the gorge (400 m) is very steep and, in some cases, you will need to get off and push. The rest of the tour is mostly on paved mountain roads.

13 Stoderzinken Tour 🍅

Starting point: Parking lot opposite Gröbming Police Station

Long climb with impressive panoramic views of the Schladminger Tauern. After a leisurely warm-up ride from Gröbming to Assach, you will begin the mountain stage via the Assacher Scharte up to

Please note: In order to comply with the bus timetable, we kindly ask you to allow other road users to overtake quickly and thus **Biking permitted:** April 15th – October 31st, 2 h after sunrise until 1 h before sunset

14 Viehberg Tour

Starting point: Parking lot opposite Gröbming Police Station \rightarrow 63,9 km $\uparrow \downarrow$ 1009 m Condition

This tour is a classic in the Schladming-Dachstein region. In the Öfen, you will wind through a series of steep switchbacks amid rocky landscapes and towering cliffs all the way up to the Vieh-

Biking permitted: May 1st to October 31st. 2 h after sunrise until 2 before sunset Tip: Take a refreshment break at the Viehbergalmen and enjoy some of the traditional local specialties served there (donuts, bread with

15 Spechtensee Tour

Steirerkas cheese, etc.).

Starting point: Irdning Tourist Information Office \rightarrow 31,4 km $\uparrow \downarrow$ 514 m Condition

A leisurely tour to the Spechtensee, suitable for sporting families especially. From Irdning over the Sallaberg to Wörschach, where you begin a moderately uphill forestry road to the Spechtensee. Locals often combine this tour with a refreshing dip in the Spech-

17 Planneralm Tour

→ 26,9 km

↑

√

√

√

948 m

This 12 km mountain tour takes you in parts along the old Plannerstraße, which has since transformed into a very peaceful forest lane. Before you tackle the final passage on the paved Planneralmstraße, you might find a short visit to the Schrabachalm mountain dairy very rewarding.

Biking permitted: June 15th – August 31st, 8 AM – 6 PM; September 1st - September 30th, 8 AM - 5 PM



19 Stalla Alm Tour

Starting point: Donnersbachwald village or Riesneralm parking lot \rightarrow 20,5 km \uparrow 582 m Kondition

A very beautiful tour with friendly huts along the way for the occasional refreshment break. From Donnersbachwald, an easy single-trail leads you to the hut village at the Lärchkaralm and via a forestry lane to the rustic Stalla Alm.

Biking permitted: May 15th – August 31st, 8 AM – 6 PM; 1st week of September, 8 AM – 5 PM

22 Riedleralm Tour

Starting point: Donnersbachwald village or Riesneralm parking lot

An easy beginners' tour for big and small. Also combines nicely with the tour to the Lärchkaralm and Stalla Alm.

Biking permitted: May 15th – August 31st, 8 AM – 6 PM;

Mörsbach Tour 🐿

Starting point: Donnersbachwald village or Riesneralm parking lot → 15 km $\uparrow \downarrow$ 776 m Condition

From the starting point, a forestry lane leads up – including a number of steeper passages – to the Mörsbachwirt, then to the upper Mörsbachalm (no refreshment point). The return ride to Donnersbachwald takes you via the Oxenalm.

Biking permitted: May 15th – August 31st, 8 AM – 6 PM; September 1st - September 30th, 8 AM - 5 PM

24 Aigen Tour

Starting point: Irdning Tourist Information Office \rightarrow 25,0 km $\uparrow \downarrow$ 577 m Condition This tour takes you via a paved mountain road with little traffic to

the top of the Vorberg, then to the Stalingrad Chapel. Here, you will have to go the last few meters on foot, finally greeted by a chapel that affords unique panoramic views stretching from the Grimming to the Dachstein.

Bike Tours in neighboring Salzburger Land

Oberhüttensee Tour

Starting point: Forstau holiday village \rightarrow 29,5 km $\uparrow \downarrow$ 972 m

SWOI Rossbrand Tour Filzmoos Starting point: Radstadt sports center

Radstadt-Rossbrand Tour Starting point: Radstadt sports center

→ 30,4 km ↑ 1.018 m Condition Bürgerberg Tour

Starting point: Radstadt sports center \rightarrow 17,9 km \uparrow 581 m Condition

Eibenberg Tour

Neuberg-Tour with Hofalm

→ 24,0 km 🔂 562 m Condition

Multi-Day Tours

Dachstein Tour

Enns Bike Path R7

Tip for you:

Trail Signs

Number and trail name

The trail map is there for you

information about the Reiteralm

Trails, the Bike park Schladming

To keep you on the right track, MTB routes are marked with

green signs, single-trails with yellow signs:

Difficulty rating (blue, red, black)

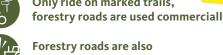
or the Singletrack Haus-Aich.

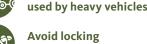
if you are looking for more

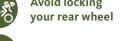


Honor Code













Bikeregion Schladming-Dachstein

26 Mountain bike Tours, Enns Bike Path, 30 charging stations, 16 Bike-Hotels

Reiteralm Trails Through endless terrain.

- 8 single & enduro trails
- 17 km total length
- Junior Trails with magic carpet
- Unique scenery
- Preunegg Jet
- Bike Shuttlebus BikeCenter

protective gear.

Gravel Bike



Numerous trails for the whole family invite you to enjoy biking fun and pleasure on the Reiteralm. On the Reiteralm Junior Trails, young fans of mountain biking are playfully prepared for the other trails in our region. This bike park is located near the top station of the Preunegg Jet lift, also offering pushbikes, junior bikes and pedal cars to rent as well as

Reiteralm Trails offers a great blend of blue-rated beginner trails and Enduro courses over exposed roots, along with impressive views of the surrounding mountain world.

This mixture of road bike and mountain bike is a hot new trend in the world of cycling.

The region of Schladming-Dachstein is tailor-made for this new trend in the cycling scene. Well-maintained gravel paths and asphalted mountain roads lead through beautiful landscapes.

You can find selected gravel bike tours at: www.schladming-dachstein.at/gravel

BOSCH Bike & Hike

An inspiring combination.

First bike, then hike – the most beautiful combo tours in the Schladming- Dachstein Region. Several recharging stations offer you the possibility to "top up" the Bosch battery on your bicycle.

Don't forget the key to release your battery as well as a bike lock!

Almkulinarik-**Tour**

For those who prefer a more relaxed approach, our Almkulinarik-Tours might be the ones for you. 14 different alpine huts have created special dishes in collaboration with star chef Richard Rauch. Each of them contains a selected ingredient, which is either self-produced or can be found around the region.

6 Almkulinarik-huts are located directly on an (e-) mountain bike route and provide you a culinary highlight on the tour. Ideal to round off a bike tour and recharge the batteries!





Only ride on marked trails, forestry roads are used commercially

used by heavy vehicles

Be considerate of grazing livestock -



the right of way

Bikepark Schladming Austria's most legendary bike park.

- 14 Lines & Trails
- 10-passenger gondola
- Bikeschool
- Uphill Flowtrail

• 40 km total length

- Bikeworld
- Jumpline with 99 Jumps
- Bikearea with magic carpet

The Bike Area, with three different courses, is located by the Märchenwiese and is the perfect place to practice riding through your first berms.

40 kilometers of trails inside Bikepark Schladming live up to every expectation. The Flowline promises pure two-wheeling enjoyment for all abilities, including simple curves and lots of waves. Meanwhile, the Uphill Flow Trail leads you and your bike from the mid-station to the top of the lifts. For advanced bikers, the Jumpline and Downhill Trail guarantee the perfect adrenaline kick. **Important**

Use of all bike courses is expressly prohibited between 6 PM and 9 AM! Hunters are active at these times.

Bike School Pekoll RiDE.eXplore.PROGRESS.

The guides at Bike School Pekoll are here to help you find your flow You can expect personalized instruction with the latest and most modern coaching techniques, suitable for all ages and skill levels. Additionally, the Bike School also offers regularly guided tours:

E-Bike Tours

- Wednesdays during the peak season Additional dates available upon request
- Camps for children and teenagers Thursday to Friday: 2-day camp Sunday to Tuesday: 3-day camp
- For more information, please visit: www.schladming-dachstein.at/bikeschool

Guided Biking

Looking for an unforgettable biking experience – be that on an MTB or E-bike? Our trained bike guides know the region like the backs of their hands and will lead you to the best trails and most scenic spots. On top of that, the pros will give you valuable tips to improve your biking technique and safety.

T: +43 (0) 650 7475702 | www.thundercreek.at

Easy Drivers Radfahrschule T: +43 (0) 664 3380490 | www.radfahrschule.at Sport Tritscher

T: +43 (0) 3687 22647-0 | www.tritscher.at Alpincenter Dachstein T: +43 (0) 3687 81 430 | www.alpincenter-dachstein.at

T: +43 (0) 676 936 79 07 | www.dachstein-bike.at

E-Bike Rentals

Dachstein Bike Guides

- Sport Hauser Kaibling Haus im Ennstal BikeCenter Reiteralm • Intersport Bachler – Schladming
- Bründl Sports Bikeworld Schladming Sport Tritscher – Schladming
- Sport Ski Willy Schildlehen and Ramsau center Aich Leisure Lake Facility • Mandl Sport 2000 - Gröbming
- Sport 2000 Schöttl Irdning

• Intersport Bachler – Ramsau

 Sport Scherz – Wörschach • Sport Scherz – Riesneralm

riesneralm@sport-scherz.at

T: +43 3680 350

E-Kidspark Riesneralm (Valley Station) All motorcycle enthusiasts between 6 and 10 years old and with a

maximum body weight of 55 kg can gain their first experiences on the track early on at the E-Kidspark. The rental course is located right next to the sports shop Sport Scherz. E-Bike rental directly at Sport Scherz:

Singletrack Haus-Aich Trail center for families & beginners.

- 3 different loops
- 5 km single trails
- varied route
- no previous mountain bike knowledge required
- for all ages
- long season duration
- also possible for children with balance bikes



In the summer of 2023, a trail center was opened between Weißenbach bei Haus and Aich. The first of its kind in the region. Thanks to the particularly environmentally friendly construction of the trails and the narrow bike paths, there are varied routes that wind through the trees. Three different loops offer fun and a special cycling experience for all age groups and skill levels. A special feature of the singletrack is its long season duration, given by the sunny location and the construction on a natural gravel ground.

Bike-Hotels

Schladming-Dachstein Bike-Hotel:

from one night Sommercard included

Laundry and drying service for bike clothes

Felsner Hotel & Restaurant****

Die Barbara**** B&B Hotel & Apparteme

Contact person for everything bike-related in

8 Reasons to stay in a

Bike-room for safe storage

Washing area for bikes

Bike-Information corner

Posers Bergwelt

guided tours, at your request

Repair tools

the hotel



Schedule:

Reiteralm Trails -Preunegg Jet gondola

May 7th to June 13th 2024 Friday to Sunday and public holidays June 28th to September 9th 2024 daily September 13th to October 21st 2024 October 25th to November 3th 2024 daily 08:45 AM to 5 PM

10-passenger Planai gondola

October 10th to November 3rd 2024 daily

September 26th to October 6th 2024 Thursday to Sunday

May 17th to October 22nd 2024 daily

Iotel Schütterhof****

9 AM to 5 PM







Mountain bike **Tours**



From June 28th to September 9th 2024

Planet Planai - Rohrmoos - Reiteralm



Erzherzog Johann Alpin Style Hotel****

Hotel Restaurant Zirngast***







Bike Shuttlebus Included with your bike ticket.

Summer 2024 Schladming Planet Planai 08:20 09:45 11:00 13:20 14:45 16:15

Talstation Gipfelbahn Hochwurzen	09:15	10:35	12:00	14:15	15:45	17:15
Rohrmoos Dorf (Kreisverkehr)	09:20	10:40	12:05	14:20	15:50	17:20
Schladming Lendplatz	09:25	10:45	12:10	14:25	15:55	17:25
Schladming Planet Planai	09:30	10:50	12:15	14:30	16:00	17:30

GF Mag. (FH) Mathias Schattleitner, Ramsauerstraße 756, 8970 Schladming Concept, Design: G.A. Service GmbH, ga-service.at Cartography: Gerhard Pilz / TVB Schladming-Dachstein Topographical basics: © Printmaps.net / OSM Contributors hotos: Christoph Oberschneider, Peter Burgstaller, René Eduard Perhab, Georg Knaus, velontou Roland Haschka, Archiv der 16 Bike Hotels Print: Wallig Ennstaler Druckerei und Verlag Ges.m.b.H. | Status: April 2024

08:40 10:05 11:20 13:40 15:05 16:35 **Reiteralm Preunegg Jet** 08:55 10:20 11:35 13:55 15:20 16:50 Reiteralm – Rohrmoos – Planet Planai Summer 2024 **Reiteralm Preunegg Jet** 09:00 10:20 11:45 14:00 15:30 17:00

08:26 09:51 11:06 13:26 14:51 16:21

08:31 09:56 11:11 13:31 14:56 16:26

All information was collected with great care, but is provided without guarantee. No liability is assume for the correctness and completeness of the information or for any editorial or technical errors or omissions. Research, typesetting and printing errors as well as changes reserved.

SCHLADMING

D/CHSTEIN

We are there for you.

